LESSON PLAN

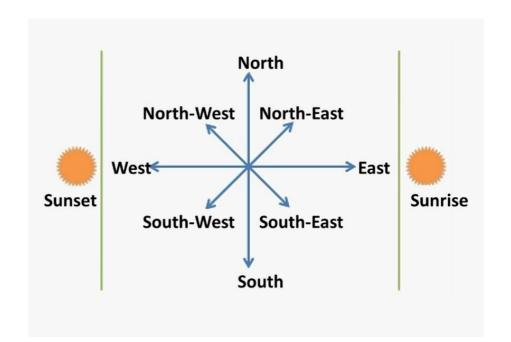
Class : VII Name of the Teacher : SUNKARI RAMBABU

Subject : **SOCIAL STUDIES** School : ZPHS, Garudabilli

Name of the Lesson/	Topic	No. of Periods	Time line for teaching		Any specific Information	
Unit	Topic	Required	From	To	Tiny specific information	
	 Introduction 				Title, Scale, Symbols, Legend,	
	 Index of a Map 	2	20/08/2022	22/08/2022	Colours, Latitudes and longitudes,	
		2			patterns are the part of Index of a	
					map.	
	 Types of Maps 		23/08/2022 23/08/		Political, Physical, Thematic and	
		1		23/08/2022	Historical maps are the types of	
Learning through Maps					maps.	
	 Political Maps 		24/08/2022 25/08/2022	These maps show political divisions		
		2		25/08/2022	like states, districts, boundaries etc.	
	Physical Maps				The maps show physical divisions	
		2	26/08/2022	27/08/2022	like mountains, plateaus, plains,	
					rivers etc.	
	 Thematic Maps 				These maps show one special feature	
		2	29/08/2022 30/08/2022		like forests, temperature etc.	
	Historical Maps			31/08/2022	These maps show historical events	
		1	31/08/2022		like Asoka empire, Maurya empire,	
					British empire etc.	

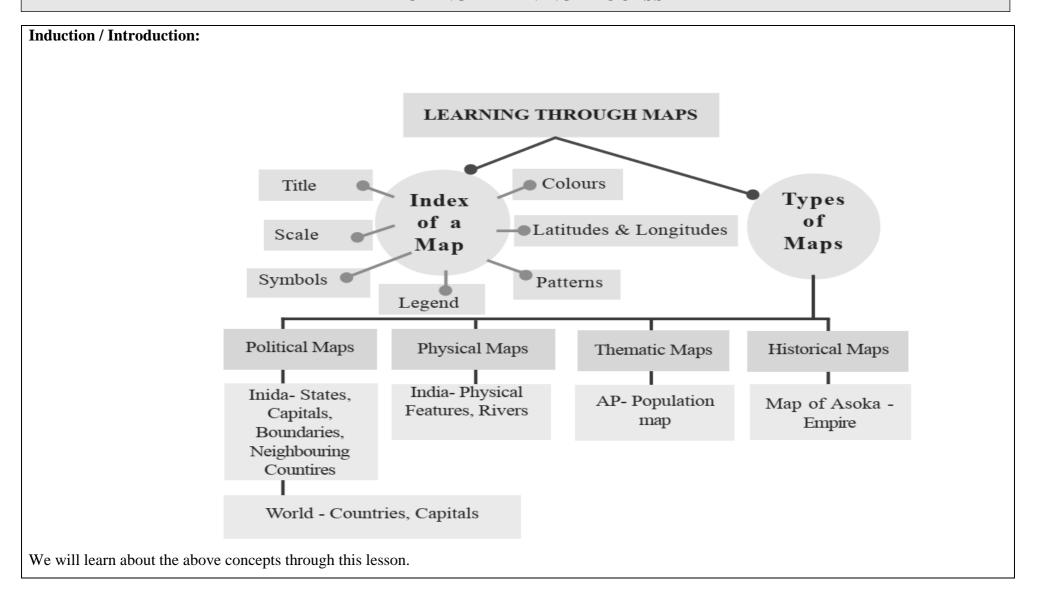
Prior Concepts / Skills:

- Know about Map, sketch
- Components of a map
- directions,
- scale,
- symbols,
- colours
- Types of maps
- Political map,
- Physical map,
- Thematic maps
- Uses maps
- Map pointing



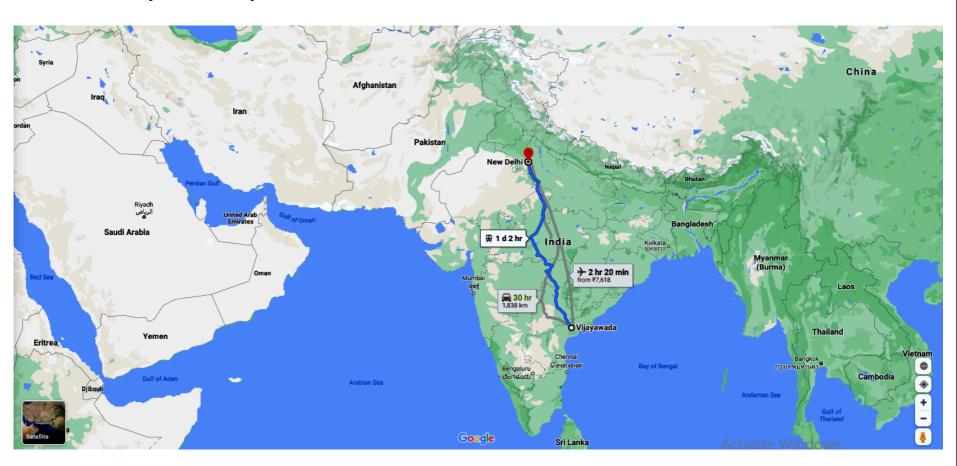
Learning Outcomes	No. of Periods
 Understand and use the index of a map like Title, Scale, Symbols, Colours, pattern in map reading, pointing and drawing. 	
 Understand various types of maps like political, physical, thematic and historical and their uses. 	
 Locate important countries in the world map, states in the India map. 	10
 Analyse various types of maps. 	
 Prepare various types of maps. 	

TEACHING LEARNING PROCESS



Experience and Reflection:

- What do you know about maps?
- What are cardinal directions?
- What are the intermediate directions?
- How scale is used to draw a map?
- What are the components of a map?



Explicit Teaching / Teacher Modelling (I Do)	Group Work (We Do)	Independent Work (You Do)	Check for Understanding Questions	TLM (Digital + Print)
An activity will be conducted		Participated in	• What are the	
based on the map 3.1 (Route		the activity based	elements of Index	
map between two places).		on the map 3.1	in a map?	
Explain about maps through the		(Route map	• How scale is used	
above activity.		between two	to draw a map?	AP SCERT
Explain about Index of a map		places).	• Draw some	Textbook
based their previous class	• Prepare a Physical map of	• Fill the boxes in	conventional	
knowledge.	Andhra Pradesh by using	Map-3.2 (India	symbols which	World Map
Ask to fill the given boxes in	the elements discussed in	States and	are useful in	
Map-3.2 (India States and	the Index of the map as a	Capitals)	preparation of a	India Map
Capitals)	group work.	Write direction	map.	
Ask to write the directions in the		in textbook in		Andhra Pradesh
given place in textbook.		the given place.		map
Ask to fill the table under the		• Fill the table		
side heading Scale based on		under the side		Globe
Map-3.2.		heading Scale		
Ask to prepare a Physical map		based on Map-		
of Andhra Pradesh by using the		3.2.		
elements discussed in the Index				
of the map as a group work.				

Group Work (We Do)	Independent Work (You Do)	Check for Understanding Questions	TLM (Digital + Print)
Participate in	Note down the	What are the various	AP SCERT
preparation of	various types of	types of maps?	Textbook
Atlas by collecting	maps.	 Name some 	World Map
various maps.		examples for maps.	India Map
			Andhra Pradesh
			map
	• Fill up the table	What is meant by	AP SCERT
	under the side	Political map?	Textbook
• Participated in	heading Political	• What are the aspects	World Map
preparation of	map based on the	shown in political	India Map
Andhra Pradesh	India Political map	map?	Andhra Pradesh
political map with	(Map-3.4).	 How political maps 	map
26 districts and a		helpful to us?	
group work.			
	• Fill up the mind	What is meant by	AP SCERT
	map under side	physical map?	Textbook
	heading Physical	• What are aspects	India Map
	map with the help	shown in physical	Andhra Pradesh
	of India-Physical	map?	map
	map (Map-3.6)		
	 Participate in preparation of Atlas by collecting various maps. Participated in preparation of Andhra Pradesh political map with 26 districts and a 	Participate in preparation of Atlas by collecting various maps. Participated in preparation of Andhra Pradesh political map with 26 districts and a group work. Participated in preparation of Andhra Pradesh political map with 26 districts and a group work. Pill up the table under the side heading Political map (Map-3.4). Fill up the mind map under side heading Physical map with the help of India-Physical	• Participate in preparation of Atlas by collecting various maps. • Participated in preparation of Atlas by collecting various maps. • Fill up the table under the side heading Political map based on the India Political map? • Fill up the mind map under side heading Physical map with the help of India-Physical map? • What is meant by Political map? • What are the aspects shown in political map? • What is meant by Political map? • What are the aspects shown in political map? • What are the aspects shown in political map? • What is meant by Political map? • What is meant by physical map? • What is meant by physical map?

Explicit Teaching / Teacher Modelling (I Do)	Group Work (We Do)	Independent Work (You Do)	Check for Understanding Questions	TLM (Digital + Print)
Explain about contour lines based the Potato activity which was given in the textbook.	 Participate potato activity related to contour lines. 	Note down about contour lines.	• Define contour lines?	
 Explain about Thematic maps and their components. Ask to prepare a thematic map of Andhra Pradesh – Population density based on the table given this lesson related to AP-Population density. 	 Participated in a thematic map of Andhra Pradesh – Population density based on the table given this lesson related to AP- Population density. 	Note down key points related thematic maps.	 What is speciality of thematic maps? Give some examples for thematic maps. 	AP SCERT Textbook India Map Andhra Pradesh map DIKSHA video Globe
 Explain about Historical maps and their components. Ask to collect some historical maps as a group work. 	 Participated in collection of Historical maps. 	Note down about historical map.	 What is meant by historical map? Give some examples for historical maps. 	AP SCERT Textbook India Map Andhra Pradesh map

Student practice Questions & Activities:

- 1. Locate the following in outline map of India.
 - a) Chennai b) Delhi
- c) Vijayawada
- d) Visakhapatnam
- 2. Fill up the correct answers to Multiple Choice Questions which were given in Improve your learning.

Assessment:

- 1. How do you identify the direction in the map?
- 2. Scale in map helps to study a place. Discuss.
- 3. What are the items you need to study a physical map?
- 4. Describe the location of India?
- 5. What are the boundaries of India?
- 6. What are the various types of maps?
- 7. How political map is different from physical map of a place?

Signature of the Teacher

Signature of the Headmaster

Visiting officer with remarks